

Saskatchewan Anglers Guide

2024-25



saskatchewan.ca/fishing



Minister's message



Hon. Christine Tell Minister of Environment

I am pleased to introduce the 2024-25 Anglers Guide and kick off another exciting year of sport fishing in Saskatchewan.

Fishing is a part of our heritage in the province of 100,000 lakes. Each year, anglers are able to explore our incredible resources and stunning views. It's a privilege that we are proud to have in Saskatchewan. However, with that privilege comes a certain amount of responsibility to protect our waters. Please familiarize yourself with the guidelines in this year's Anglers Guide to make sure every fishing adventure is safe and legal.

We also ask for your help protecting our waters from the ongoing threat of aquatic invasive species; get to know what they look like, and report any sightings immediately to the Saskatchewan Turn in Poachers and Polluters (TIPP) line at 1-800-667-7561. Prevention is also key - always remember to clean, drain and dry your equipment. This includes everything from your lines, to your tacklebox, to your boat and even your paddle boards. Do your part to make sure Saskatchewan waters keep their pristine ecosystem free from unwanted friends.

The truly breathtaking amount of freshwater that Saskatchewan is able to access is something that we should not take for granted. Please have a safe and successful year of fishing!

Land acknowledgement

Saskatchewan is situated on the territories of Treaties 2, 4, 5, 6, 7, 8 and 10 – the traditional lands of the Cree, Dene, Dakota, Lakota, Nakota and Salteaux Nations, and the home of the Métis. We acknowledge and respect the rights of the Nations to practice traditional harvest across the province and recognize that our waters are shared by all of Saskatchewan's people.

Table of contents

Introduction	1				
Anglers extras					
What's new for 2024-25	3				
Proposed changes for 2025-26	3				
Aquatic Invasive Species	4				
HABISask	4				
Purchasing a licence	4				
Licensing fees and requirements					
Season dates and general limits	6				
Summary of Saskatchewan's fishing regulations					
General prohibitions	7				
Fishing with bait	8				
Ice fishing	8				
Bow fishing	9				
Underwater spear fishing	9				
Management zones and special regulations					
Using zone regulation information	10				
Catch-and-release waters	10				
Southern zone	11				
Central zone	15				
Northern zone	24				
Catch-and-release fishing					
Neigh your fish with a ruler					
Fish of Saskatchewan					

Introduction

This guide is intended for use as a reference and is not a legal document. The contents of this guide apply from April 1, 2024 to March 31, 2025; however, there may be updates to the online version of the guide following the release of the printed version. It is the responsibility of the angler to be informed of any changes prior to fishing. Up-to-date guides can be found at <u>saskatchewan.ca/fishing</u>.

The general regulations in this guide apply to all provincial Crown waters in Saskatchewan, excluding federal waters (e.g. Prince Albert National Park). If you plan to fish a water that is listed in the special regulations, you must comply with any additional restrictions identified for that water. More information can be found in the regulations sections of this guide.

Free Fishing Weekends

July 13-14, 2024

February 15-17, 2025

Anglers extras

Get all of your fishing information in one spot at <u>saskatchewan.ca/fishing</u>. An online guide, tools and tips are available for your Saskatchewan fishing adventures.



Same fish, different waters



Competitive fishing events





Packaging your fish



Ethical angling



Winter ice fishing



Fishing safety





HABISask mapping

Have a question? Call **1-800-567-4224** (in North America) or email **centre.inquiry@gov.sk.ca**

What's new for 2024-25

Reduced limits:

Cold Lake:

• Lake trout limit one, which must be between 65 – 70 cm.

Ministikwan Lake:

- Walleye limit two, only one may exceed 55 cm.
- Pike limit three, only one may exceed 75 cm.

Nemeiben Lake:

• Catch and release 1 (CR1) limits . Limit is inclusive of fish caught on both Nemeiben and Head Lakes.

Pierce Lake:

• Lake trout limit one, which must be between 65 - 70 cm.

Proposed changes for 2025-26

Reduced limits:

Largemouth bass limit change:

• Largemouth bass limit zero (0), province wide.

Aquatic Invasive Species

Aquatic Invasive Species (AIS) have been found in a number of nearby provinces, including Ontario and Manitoba, as well as many U.S. states. These species pose a significant threat to Saskatchewan waters. Transporting watercraft into Saskatchewan could result in the unintentional introduction of AIS, as they are often incredibly small or hard to identify and may go undetected.

Anyone transporting watercraft into the province should call 1-800-567-4224 for watercraft inspection information prior to launching in Saskatchewan, or any other jurisdiction in Western Canada.

HABISask

Hunting, Angling and Biodiversity Information of Saskatchewan (HABISask) is a client-centred, online mapping tool available on your desktop or mobile device. Angling features include water body locations, fish species presence, fish stocking history, special regulations, bathymetric (underwater depth) map links, fisheries management zones, fisheries biologist management areas and conservation officer field offices. For more information, visit <u>saskatchewan.ca/fishing</u>.



Going fishing? Remember to purchase your licence.

Did you know that 30 per cent of all angling licence revenue goes into the Fish and Wildlife Development Fund to help manage our fisheries resources?

Contact our confidential, 24-hour Turn In Poachers (TIPP) service if you notice someone fishing in closed spawning areas, exceeding the limit or using illegal gear. All reports are investigated.

Confidential TIPP line 1-800-667-7561or submit a report online to saskatchewan.ca/TIPP.

Purchasing a licence



Angling licences are available:

- Online: <u>saskatchewan.ca/fishing</u>
- In-person: Ministry of Environment offices, select provincial parks or private issuers
- By phone: 1-855-848-4773 (8 a.m. to 9 p.m.) (Please allow 10 business days for delivery)

If purchasing online, you will require a Hunting, Angling and Trapping Licence (HAL) System account. If you have an existing account, use your HAL identification number or your previously registered secondary identification number. You do not need to create a new account if you have previously registered for HAL. If you require assistance, call 1-855-848-4773 (8 a.m. to 9 p.m.).

Licensing fees and requirements

Saskatchewan resident (details below)	All licences include
Age 16 to 64	GST (goods and services tax)
- Annual (*auto renewal option available in HAL se	lf-serve) \$42
- Three-day (consecutive days)	\$21
- One-day	\$15
Canadian Armed Forces veteran (details below)	Free
Senior (65 and older) - no licence required	
Youth (under 16) - no licence required	
Canadian resident (details below)	
Age 16 and older	
- Annual	\$86
- Three-day (consecutive days)	\$46
- One-day	\$23
Canadian Armed Forces veteran (details below)	Free
Youth (under 16) - no licence required	
Non-resident (details below)	
Age 16 and older	
- Annual	\$115
- Three-day (consecutive days)	\$57
- One-day	\$28
Youth (under 16) - no licence required	
*Note: Annual angling licences expire March 31, 20	25.

Saskatchewan resident: A person who is a Canadian resident with a principal residence in Saskatchewan and has lived in the province for three months immediately preceding the date of licence purchase or is a regular member of the Canadian Armed Forces who was a Saskatchewan resident when recruited or deployed from the province.

Canadian resident: A person who has a principal residence elsewhere in Canada and is a Canadian citizen or has lived in Canada for 12 months immediately preceding the date of licence purchase.

Non-resident: A person who is not a Saskatchewan or Canadian resident.

Senior: A Saskatchewan resident 65 years of age or older who produces proof of age and Saskatchewan residency does not require an angling licence, but must meet all other fishing regulations. Out-of-province seniors require a licence.

Canadian Armed Forces veteran: A veteran is a Saskatchewan or Canadian resident who is a former member of the Canadian Armed Forces, has successfully undergone basic training and has been honourably discharged.

For more information on eligibility requirements, please visit saskatchewan.ca/fishing.

Season dates and general limits

Season dates

2024-25 Open Close Southern Zone May 5, 2024 March 31, 2025 Central Zone May 15, 2024 March 31, 2025 Northern Zone April 15, 2025 May 25, 2024 *See pages 11 to 28 for alternate season dates for certain waters. For example, Lake of the Prairies opens on May 13, 2024.

Catch limits

- Limit refers to the maximum number and size of fish you are allowed to retain or have in your possession. Anglers may possess no more than one limit of each fish species at any time. This includes fish that are eaten or given away that day, as well as all fish that are at your camp, being transported by or for you, or fish that are in storage.
- General limits apply to most provincial Crown waters in Saskatchewan. . However, some waters have special regulations that further restrict angler harvest or activity. These exceptions to the general regulations must be complied with when fishing any of the listed waters (see page 11-28).
- Fish length: measure the fish's total length with its tail pinched (see page 31).

Arctic grayling	2	only one may exceed 35 cm
Bigmouth buffalo	0	
Burbot	8	
Channel catfish	1	which cannot exceed 60 cm
*Goldeye	8	
Lake trout	3	only one may exceed 65 cm
Largemouth bass	2	
Northern pike	5	only one may exceed 75 cm
Perch	25	
Rock bass	6	
*Stocked trout	5	all species combined
Smallmouth bass	0	
Sturgeon	0	
*Walleye	4	only one may exceed 55 cm
Whitefish	8	· · ·

General limits

Stocked trout species include brook, brown, rainbow and tiger trout and splake.

*Walleye includes sauger and saugeye

Releasing fish

All fish that cannot be legally retained must be immediately released back into the waters from which they were taken, in a manner that causes the least harm to the fish. For example, a species or size of fish for which the limit is zero or any fish caught after you have already kept your limit of that fish species.

Summary of Saskatchewan fishing REGULATIONS

Sport fishing in Saskatchewan is regulated by *The Fisheries Regulations* that are made pursuant to *The Fisheries (Saskatchewan) Act, 2020.* Below is a summary of the major regulations, which apply to all provincial Crown waters and roadways in Saskatchewan (excluding federal waters (e.g. Prince Albert National Park)) and must be complied with at all times. Complete copies of the Act and Regulations may be obtained from Publications Saskatchewan at <u>publications.saskatchewan.ca</u> or by calling 1-800-226-7302.

General prohibitions

It is unlawful to:

- Angle without possessing a valid Saskatchewan angling licence, unless the angler is under 16 years of age, a Saskatchewan resident senior or an individual with a recognized Treaty or Aboriginal right to fish for food in Saskatchewan.
- Fail to produce a licence upon the request of an officer (digital or paper).
- Fish on the Saskatchewan portion of boundary waters without a valid Saskatchewan angling licence, unless otherwise specified.
- Fail to stop a vehicle or watercraft (boat, canoe, kayak, dinghy or any other water-based vessel) when requested by an officer.
- Fail to stop and submit to an inspection station when transporting watercraft.
- Assist or fish with individuals who are fishing for food pursuant to their Treaty or Aboriginal rights. This does not apply if:
 - The rights-bearing person(s) does not exceed the maximum number or size of fish permitted by angling under these regulations; or
 - The accompanying person has a recognized Treaty or Aboriginal right to fish for food in Saskatchewan; or

- The accompanying person is a member of their immediate family (immediate family members include the individual's father, mother, grandfather, grandmother, brother, sister, child, spouse or common-law spouse).
- Possess fish taken for food by an individual under their Treaty or Aboriginal fishing rights, unless you are a member of their immediate family or have a Treaty or Aboriginal right to fish for food in Saskatchewan.
- Fish in closed waters or during a closed season.
- Take more fish than the limit specifies (limit includes fish stored or eaten for shore lunch).
- Take more than the Saskatchewan limit of fish on boundary waters with Alberta, Manitoba, the Northwest Territories and Prince Albert National Park, unless otherwise specified.
- Transport fish taken by angling that are skinless, cut or packaged so that the species, number and length cannot be determined.
- Sell, waste or barter fish taken by angling.
- Fish with more than one line in open waters.
- Be more than 25 metres (27.3 yards) from your fishing line.
- Be in any place where your fishing line is not visible at all times.

7

- Use more than four hooks on one line (a lure with a gang of hooks is considered one hook).
- Possess or use any spring-loaded gaff or spring-loaded hook.
- Use a dipnet to take fish, except to land fish taken by angling.
- Collect crayfish for any purpose, including consumption.
- Use lights, firearms, chemicals, electric shockers or explosives to catch or kill fish. Only a light that is part of a lure attached to a line used in angling may be used to attract fish.
- Take fish by snaring or snagging.
- Grapple or use only your hands to take or attempt to take fish.
- Use fish traps or nets to take fish, unless specifically licensed to do so.
- Tamper with or take fish from a net, trap or holding device without the owner's permission.
- Fish within 100 metres of any net, trap or fish-holding device.
- Fish in any manner within 23 metres (25 yards) downstream from the lower entrance to any fishway, obstruction or leap.
- Import into Saskatchewan or transport within Saskatchewan any live fish or live fish eggs.
- Transport watercraft on a highway if it has a blocked drainage hole in the lower hull or bilge.

Fishing with bait

- Live fish may not be used as bait. Only baitfish that are dead and have been commercially frozen or preserved may be used.
- All frozen fish to be used as bait in Saskatchewan (including smelt) that originate from Ontario, Quebec, Indiana, Illinois, Michigan, Minnesota, New York, Ohio, Pennsylvania or Wisconsin require proof that the fish are certified-free of viral hemorrhagic septicemia (VHS).

- Live leeches may not be imported into Saskatchewan. Only leeches originating within Saskatchewan may be used as live bait. Canadian and non-resident anglers must provide proof (upon request) that their live bait was purchased in Saskatchewan.
- Frogs, salamanders and crayfish may not be used as bait.
- The non-edible parts of a fish legally taken by angling (such as the eye, belly skin or internal organs) can be used as bait. The fish from which the parts were taken must be dead and included in your limit.
- A plant protection import permit from the Canadian Food Inspection Agency (CFIA) is required to import night crawlers into Canada. For more information, email <u>cfia.ias-</u> <u>eee.acia@canada.ca.</u>

Ice fishing

- Two lines may be used when ice fishing, but they must be within sight and 25 metres (27.3 yards) of the person who set or is using them.
- Only gaffs with a J-hook end may be used to land fish while ice fishing, and the gaffs cannot be more than 1.5 metres (1.6 yards) long. Use or possession of a spear on ice-covered waters is prohibited.
- Ice fishing shelters south of Highway 16 must be removed from the ice no later than March 15. Ice fishing shelters north of Highway 16 must be removed no later than March 31.
- Storing or leaving ice fishing shelters on public land, or on private land without the landowner's consent, is prohibited.
- Ice fishing shelters left unattended on the ice must have the owner's full name, address and phone number in legible letters at least 2.5 centimetres (one inch) high on the outside of the shack.

Bow fishing

- Bow fishing season is open from April 2024 to March 2025.
- A valid Saskatchewan angling licence is required.
- Bow fishing is permitted for carp and suckers only – the taking of game fish
 and bigmouth buffalo by bow and arrow is prohibited.
- No fish taken by bow fishing may be released or wasted. The unauthorized disposal of fish taken by bow fishing is prohibited on public or private land.
- Fish arrows must be attached to the bow or archer with a line strong enough to retrieve impaled fish.
- A bow and arrow is defined as a firearm and cannot be used or possessed in:
 - Provincial and regional parks or provincial recreation sites; or
 - A federal migratory bird sanctuary
 (call Environment and Climate Change Canada at 306-836-2022 for further information).

Underwater spear fishing

- Anyone possessing a valid Saskatchewan angling licence may spear fish in Saskatchewan waters.
- Species limits are the same as those for hook and line angling.
- No fish taken by spear fishing may be released.
- Pneumatic guns may be used for spear fishing in Saskatchewan.
- No fish may be taken by underwater spear fishing unless the diver is submerged or swimming in the water.
- Spears shall be secured to the gun or the diver by a line not exceeding five metres (5.5 yards) and of sufficient strength to withstand the operating tension of the spear gun.
- The use of explosive charges or any gas, other than air, as a spear gun propellant are not permitted.
- All underwater spear fishers must display a scuba diver's flag while fishing.
- No underwater spear fishing is allowed within 100 metres (109 yards) of a buoyed swimming area.

Don't transfer live fish – it's the law

Transferring and introducing live fish into Saskatchewan waters is prohibited and can result in significant impacts to our fisheries. If you suspect anyone of transferring or introducing live fish into provincial waters, please contact the Turn in Poachers and Polluters (TIPP) line at 1-800-667-7561 or visit saskatchewan.ca/TIPP.

Transport and storage of fish

A person who stores and/or transports fish for another angler must clearly identify on the package in ink, the name, address and fishing licence number of the owner and the number of fish in the package.

Management zones and special regulations

Saskatchewan is divided into three management zones for angling regulation. A number-letter combination after the water's name corresponds to the map location on the zone page. All lakes intersected by zone borders fall into the zone immediately north of that border.

The waterbodies listed in the following tables have special, individual regulations that further restrict angler use. These special regulations are specific for each listed waterbody and must be complied with when fishing those waters. **New regulations for a specific waterbody have the waterbody's name in red along with an asterisk (*).**

Zone	Species	Limit	Information				
CR1	Arctic grayling	1					
	Lake trout	2	only one may exceed 65 cm				
	Northern pike	3	only one may exceed 75 cm				
	Walleye/Sauger/Saugeye	2	only one may exceed 55 cm				
	For all other fish species lin	nits,	see pages 6 and 11 to 28.				
CR2	Arctic grayling	Arctic grayling 1 which cannot exceed 35 cm					
	Lake trout	2 none may exceed 65 cm					
	Northern pike	3 none may exceed 75 cm					
	Walleye/Sauger/Saugeye	2	none may exceed 55 cm				
	For all other fish species li	mits,	see pages 6 and 11 to 28.				
CR3	Limit of one fish only per o	day, v	vhich can be either an:				
	Arctic grayling	1	which cannot exceed 35 cm				
or	Lake trout	1	which cannot exceed 65 cm				
or	Northern pike	1	which cannot exceed 75 cm				
or	Walleye/Sauger/Saugeye 1 which cannot exceed 55 cm						
	For all other fish species li	mits,	see pages 6 and 11 to 28.				

Catch-and-release (CR) waters

Barbless hooks are mandatory

Barbless hooks are required on all catch-and-release (CR) waters in Saskatchewan, as well as Lake of the Prairies, Athapapuskow and Tobin lakes.

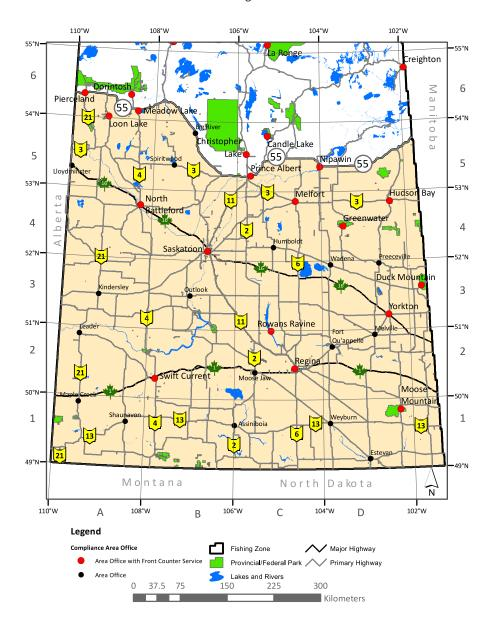


Southern zone - special regulations

11

2024-25 season dates: May 5, 2024 to March 31, 2025

See page 10 for catch-and-release (CR) water species limits. Contact your local ministry office or the Inquiry Centre at 1-800-567-4224 for clarification of all regulations.



Southern zone

Indicates CR water Indicates stocked trout water - open all year Please note: all dates are inclusive.

Water	Мар	Special regulation	Water	Мар	Special regulation
Assiniboia Reservoir	C1	Perch limit 10	Buffalo Pound Lake	2C	Perch limit 10
Battle Creek	1A	Stocked trout limit 3, only 1 over 43 cm	Burton Lake	4C	Electric boat motors only
Bauman Reservoir	2B	Stocked trout; open all year	Calf Creek	1A	Stocked trout limit 3, only 1 over 43 cm
Bear Creek	1A	Stocked trout limit 3, only 1 over 43 cm	Caton Creek	1A	Stocked trout limit 3, only 1 over 43 cm
Belanger Creek	1A	Stocked trout limit 3, only 1 over 43 cm	Chitek Lake	5B	Walleye limit 3, only 1 over 55 cm;
Bell Pond	4A	Stocked trout limit 2; open all year			Indian Bay closed to all fishing all year
Big Jumbo Lake	6A	Walleye limit 3, only 1 over 55 cm	Chris Johnson Lake	3D	Pike limit 3, only 1 over 75 cm; perch
Biggar Pond	4B	Stocked trout limit 2; open all year	(Miracle)		limit 10
Bill's Lake	4D	Stocked trout; open all year	Coal Pit - SPC - C	1D	Stocked trout; closed April 1 to May 4
Birch Lake	1D	Electric boat motors only	Condie Reservoir	2C	Perch limit 10; motors prohibited
Blackstrap Reservoir	3B	Walleye limit 2, only 1 over 55 cm;	Conglomerate Creek	1A	Stocked trout limit 3, only 1 over 43 cm
		pike limit 3, only 1 over 75 cm; perch	Constance Lake	5B	Stocked trout limit 3, only 1 over 43 cm;
		limit 10; whitefish limit 4; burbot limit			closed April 1 to May 4
		4; central causeway and 100 m on	Cowan River	6B	River section between Cowan Dam
		either side closed to angling all year			and Highway 55 centerline closed to
Boiler Creek	1A	Stocked trout limit 3, only 1 over 43 cm			angling April 1 to May 14
Bone Creek	1A	Stocked trout limit 3, only 1 over 43 cm	Cutknife Pond	4A	Stocked trout limit 2; open all year
Bradwell Reservoir	3B	Walleye limit 2, only 1 over 55 cm; pike	David Laird Pond	4A	Stocked trout limit 2; open all year
		limit 3, only 1 over 75 cm; perch limit 10	Deer Lake	5B	Stocked trout; open all year
Brightwater Creek	3B	Creek upstream from the west	Dellwood Reservoir	3C	Walleye limit 2, only 1 over 55 cm; pike
		boundary of Sec. 21, Twp. 30, Rge. 4			limit 3, only 1 over 75 cm; perch limit 10
		closed to angling March 1 to May 14	Denzil Pond	4A	Stocked trout limit 2; open all year
Brightwater	3B	Walleye limit 2, only 1 over 55 cm; pike	Dr. Mainprize Pond	1D	Stocked trout limit 2; open all year
Reservoir		limit 3, only 1 over 75 cm; perch limit 10	Eagle Creek Pond	4B	Stocked trout limit 2; open all year
Broderick Reservoir	3B	Walleye limit 2, only 1 over 55 cm; pike	Exner Lake	6A	Stocked trout limit 3, only 1 over 43 cm;
		limit 3, only 1 over 75 cm; perch limit 10			open all year
Buffalo Pound Pond	2C	Stocked trout limit 2; open all year;	Fishing Lake	3D	Walleye limit 2, only 1 over 55 cm;
		boat motors prohibited			pike limit 3, only 1 over 75 cm

Water	Map	Special regulation	Water	Map	Special regulation
Five Mile Dam	2A	Stocked trout limit 2, only 1 over 43 cm;	Last Mountain Lake	3C	Big Arm Bay and its tributaries lying
	_, .	open all year			west of 105°18'9" and Last Mountain
Fairwell Creek	1A	Stocked trout limit 3, only 1 over 43 cm			Creek between main PFRA control
Frenchman River	1A	Stocked trout limit 3, only 1 over 43 cm			structure and Last Mountain Lake,
Greenwater Lake	4D	Walleye limit 2, only 1 over 55 cm			including Lewis Creek west of
Harley Pond	1D	49°4' 102°47'; closed to angling all year			105°17'20", closed to angling March 1
Hay Meadow Creek	1C	Stocked trout limit 2			to May 14
Hudson Bay Pond	4D	Stocked trout limit 2; open all year	Lisieux Pond	1C	Stocked trout limit 2; open all year
Iroquois Lake	5B	Whitefish limit 4	Little Fishing Lake	5A	Whitefish limit 4
Kerrobert Reservoir	3A	Stocked trout limit 2; open all year	Little Jackfish Lake	3D	Electric boat motors only
Kipling Reservoir	2D	Stocked trout; open all year	Little Jumbo Lake	6A	Walleye limit 3, only 1 over 55 cm
Lady Lake	4D	Stocked trout; open all year	Lloydminster Pond	5A	Stocked trout limit 2; open all year
Lake Diefenbaker	3B	Irrigation bay of Coteau Bay closed to	Loch Leven	1A	Stocked trout limit 2, only 1 over 43
		angling March 1 to May 14			cm; open all year; boat motors over 5
Lake Diefenbaker	3B	Stocked trout limit 1 on river section			hp prohibited; southern 50 m of lake
Tailwaters		between Gardiner Dam and Enbridge			closed to angling April 1 to May 31
		pipeline crossing at 51°21' 106°59'			and October 1 to November 30
Lake of the Prairies	3D	Lake upstream from the Shellmouth	Lower Makwa Lake	6A	Walleye limit 3, only 1 over 55 cm
		Dam, including the Assiniboine River to	Luseland Pond	4A	Stocked trout limit 2; open all year
		1.6 km south of Highway 357: walleye	Macklin Borrow Pit	4A	Stocked trout limit 2; open all year
		/sauger limit 4 (combined), none may	Macklin Pond	4A	Stocked trout limit 2; open all year
		exceed 45 cm; pike limit 4, none may	Madge Lake	3D	Walleye limit 4, only 1 over 55 cm
		exceed 75 cm; perch limit 25 (sizes are			and none may be 38 cm or less
		total length without tail pinched);	Maidstone Pond	5A	Stocked trout limit 2; open all year
		mandatory barbless hooks. Manitoba	Mantario Pond	3A	Stocked trout limit 2; open all year
		or Saskatchewan licence is valid on	Marean Lake	4D	Walleye limit 2, only 1 over 55 cm
		lake; season opens on the	Melfort Pond	4C	Stocked trout limit 2; closed April 1 to
		Saskatchewan part of the lake May 13			May 4

Indicates CR water Indicates stocked trout water - open all year Please note: all dates are inclusive.

Southern zone

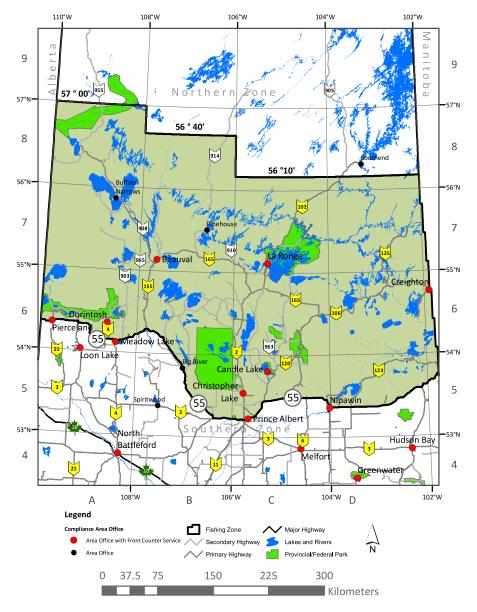
Indicates CR water Indicates stocked trout water - open all year Please note: all dates are inclusive.

Water	Map	Special regulation	Water	Map	Special regulation
Melville Reservoir	2D	Perch limit 10; electric boat motors	Reid Lake (continued)	2A	to angling March 15 to May 4
		only	Round Lake	5A	Stocked trout; closed April 1 to May 4
*Ministikwin Lake	5A	Walleye limit 2; only 1 over 55 cm; pike	Saskatoon Trout	4B	Stocked trout limit 1
		limit 3, only one over 75 cm; whitefish	Pond		
		limit 4; waters around Bear Island	Scott Reservoir	4A	Stocked trout; open all year
		closed to angling April 1 to June 30	Shuard Creek	1A	Stocked trout limit 3, only 1 over 43 cm
Moose Mountain	1D	Creek from Moose Mountain Lake to	Smuts Lake	4B	Maximum boat speed 25 km/hr
Creek		#361 grid road bridge closed to angling	Steep Creek Pond	5C	Stocked trout; open all year
		April 1 to May 14	Steistol Lake	4D	Stocked trout; open all year; boat
Moosomin	2D	Walleye limit 2, only 1 over 55 cm; pike			motors prohibited
Reservoir		limit 3, only 1 over 75 cm; perch limit 10	Sucker Creek	1A	Stocked trout limit 3, only 1 over 43 cm
Nesland Lake	5B	Stocked trout limit 3; open all year	Suffern Lake	4A	Stocked trout limit 3, only 1 over 43 cm;
Olson Lake	5B	Stocked trout; open all year			open all year
Oscar Creek	4B	Stocked trout limit 2	Swift Current Pond	2B	Stocked trout limit 2; open all year
Oyama Reservoir	2C	Perch limit 10	Swift Current Creek	1A	Stocked trout limit 3, only 1 over 43 cm
Peck Lake	5A	Whitefish limit 4; Southwest Bay closed	Tisdale Borrow Pit	4D	Stocked trout limit 2; open all year
		to angling December 15 to January 15	Tisdale Trout Pond	4C	Stocked trout limit 2; open all year
Picnic Lake	5A	Stocked trout; closed April 1 to May 4	Upper Makwa Lake	6A	Walleye limit 3, only 1 over 55 cm
Pike Lake	3B	Boat motors over 10 hp prohibited	Waldheim Pond	4B	Stocked trout limit 2; open all year
Pine Cree Creek	1A	Stocked trout limit 3, only 1 over 43 cm	White Bear	2A	Stocked trout; open all year
Poplar Ridge Lake	5B	Stocked trout; open all year	Reservoir		
Rafferty Reservoir	1D	Walleye limit 3, only 1 over 55 cm;	Wilson Lake	3D	Stocked trout; closed April 1 to May 4
(McDonald Lake)		perch limit 10	Wynard Reservoir	3C	Stocked trout; open all year
Redberry Pond	4B	Stocked trout limit 2; open all year	Yonker Lake	4A	Stocked trout; open all year
Reid Lake	2A	Perch limit 10; Reid Lake and its	Zelma Reservoir	3C	Walleye limit 2, only 1 over 55 cm; pike
		tributaries and Swift Current Creek			limit 3, only 1 over 75 cm; perch limit 10
		upstream to Highway 37 closed(cont)			

Central zone - special regulations

2024-25 season dates: May 15, 2024 to March 31, 2025 See page 10 for catch-and-release (CR) water species limits. Contact your local ministry office or the Inquiry Centre at 1-800-567-4224 for clarification of all regulations.





Central zone

Indicates CR water

Indicates stocked trout water - open all year Please note: all dates are inclusive.

Water	Map	Special regulation	Water	Мар	Special regulation
Amisk Lake	6D	See Sturgeon Weir River	Ballantyne River	6D	and 1 km east of the river mouth
Atchison Lake	6A	Stocked trout; open all year	(continued)		and then south to the shore closed
Athapapuskow Lake	6D	Walleye/sauger limit 4 (combined),			to all fishing March 1 to June 15
		none may exceed 55 cm; pike limit 4,	Baptiste Lake	8B	(56°11' 106°25') CR3 limits
		none may exceed 75 cm; lake trout	Barker Lake (includes	7C	Walleye limit 2, only 1 over 55 cm;
		limit 1, none may exceed 65 cm;	Devil, McNichol, Otter)		pike limit 3, only 1 over 75 cm
		Saskatchewan or Manitoba angling	Beatty Lake	6B	Stocked trout; open all year
		licence is valid on the Saskatchewan	Berna Lake	7C	Stocked trout; open all year
		part of the lake; mandatory barbless	Besnard Lake	7B	200 m on each side of the narrows
		hooks			bridge and all of Mercer Bay
Attree Lake	6D	See Sturgeon Weir River			closed to angling all year
Bad Carrot Lake	6D	Bad Carrot Lake and River and part of	Big Sandy Lake	6C	Walleye limit 1
		Bertrum Bay of Hanson Lake within 1	Bittern Lake	5C	Walleye limit 3, only 1 over 55 cm
		km of Bad Carrot River mouth closed	Blair Lake	8C	(56°08' 104°26') CR1 limits
		to angling March 1 to May 31	Broad Creek	6A	See Keeley Lake
Ballantyne Bay	6D	All waters of Ballantyne Bay of	Burtlein Lake	6C	Stocked trout; open all year; boat
		Deschambault Lake lying south of a			motors over 5 hp prohibited
		straight line joining a jut of land on	Caddis Lake	6C	Stocked trout limit 3, only 1 over 43
		the east shore of the bay at			cm; open all year
		54°34'24" 103°33'43" to the most	Camp Ten Lake	6B	Stocked trout; open all year
		southeast point on Williams Island	Candle Lake	5C	Walleye limit 3, only 1 over 50 cm
		and a point of land on the west shore			(see Fisher creek)
		of the bay at 54°34′24″ 103°37′4″	Canoe Lake	7A	Walleye limit 1; closed to angling
		closed to all fishing March 1 to			March 1 to May 14, except Jans
		June 15			Bay, Wepooskow Bay and Narrows
Ballantyne River	6D	River and part of Ballantyne Bay of			are closed to all fishing all year
		Deschambault Lake extending	Caribou Creek	6C	From Upper to Lower Fishing Lake
		approximately 1.5 km north(cont)			closed to angling April 1 to May 31

Indicates CR water Indicates stocked trout water - open all year Please note: all dates are inclusive.					
Water	Map	Special Regulation	Water	Map	o Special Regulation
Carl Creek Chachukew Lake	6A 7D	Walleye limit 3, only 1 over 55 cm Medicine Rapids closed to all fishing March 1 to May 31	Deschambault Lake	6D	See Ballantyne Bay, Ballantyne, Oskikebuk Puskwakau rivers and Fisher and Palf creeks
Chopper Lake	6C	Closed to all fishing all year	Devil Lake (includes	7C	Walleye limit 2, only 1 over 55 cm;
Churchill Lake	7A	Walleye limit 3, only 1 over 55 cm	Barker, McNichol, Otter)		pike limit 3, only 1 over 75 cm
Churchill River	7C	See Barker, Devil, McNichol and Otter Lakes – aggregate limit	Diamond Lake	6C	Stocked trout; open all year; electric boat motors only
*Cold Lake	6A	Walleye limit 3, none may be less	Dillon River	7A	Walleye limit 3, only 1 over 55 cm
		than 50 cm; pike limit 1, which must	Dingwall Lake	7C	(55°29' 104°36') CR3 limits
		be over 63 cm; lake trout limit 1,	Dog Lake	6B	Stocked trout; open all year
Cold River	6A	walleye limit 3, only 1 over 55 cm; lake trout limit 1, which must be over 75 cm; closed to angling	Dore Lake	6B	Walleye limit 1, which must be 55 cm or greater; all waters of Bazill Bay (54°42' 107°32') lying south of a straight line joining a point of land on the west bank of Bazill Bay at 54°44'32'' 107°33'10'' to the northern tip of Smith Island in Bazill Bay and the northern tip of a point of land on the east bank of Bazill Bay at 54°43'42" 107°27'14'' closed to angling all year
Cora Lake	6C	September 15 to November 15	Dorothy Lake Douglas Lake	6C 6D	Stocked trout; closed April 1 to May 14 Boat motors prohibited
Cora Lake	6C 6D		Douglas Lake	6D 7C	Stocked trout; open all year
comenie Lake	50	to all fishing March 1 to May 31	Dunajski Lake	7C	(55°00' 104°37') CR3 limits
Cub Creek	6C	From Dupueis Lake to Little Bear Lake closed to angling April 1 to May 31	East Trout Lake	6C	Lake trout limit 2, only 1 over 65 cm; lake trout limit 0 from September 10
De Balinhard Lake	6A	Walleye limit 3, only 1 over 55 cm			to November 10; pike limit 4, only 1
Delaronde Lake	6B	Walleye limit 3, only 1 over 55 cm			over 75 cm

Indicates CR water Indicates stocked trout water - open all year Please note: all dates are inclusive.

Central zone

Indicates CR water		Indicates stocked trout water - open all year P	lease note: all dates are inclusiv	e.	
Water	Мар	Special regulation	Water	Мар	Special regulation
Easterby Lake	7C	(55°34' 105°28') CR3 limits	Head Lake	7C	(55°16' 105°34') CR1 limits
Eldridge Lake	7D	(55°12' 103°57') CR1 limits	Hildred Lake	6A	Walleye limit 3, only 1 over 55 cm
Emmeline Lake	7B	(55°00' 106°22') CR3 limits	Hirtz Lake	6A	Walleye limit 3, only 1 over 55 cm
Eyahpaise Lake	7D	(55°35' 105°35') CR3 limits	Houlding Lake	7C	(55°04' 104°04') CR3 limits
Feldspar Lake	7C	Stocked trout; open all year	Humphrey Lake	6A	Walleye limit 3, only 1 over 55 cm
Fern Lake	6A	Stocked trout limit 3, only 1 over	Iskwatam Lake	7D	Southwest bay of Iskwatam Lake at
		43 cm; open all year.			55°33'30" 103°08'30", including small
Fifth Lake	6A	Walleye limit 3, only 1 over 55 cm			river entering from Pow Lake, closed
First Mustus Lake	6A	Walleye limit 3, only 1 over 55 cm			to all fishing March 1 to May 31
Fisher Creek	5C	Walleye limit 3, only 1 over 50 cm;	Iskwatikan Lake	7C	CR1 limits
		creek and part of Candle Lake near	Jackson Lake	7C	(55°28' 105°38') CR3 limits
		creek mouth closed to angling March	Jade Lake	6C	Stocked trout; open all year; electric
		15 to May 14; boat motors prohibited	(Big and Little)		boat motors only
		between Candle Lake and Highway 265	Jan Lake	6D	Unnamed long narrow bay on the
Fisher Creek	6D	Creek and all of Fisher Bay east of			northeast shore of the main part of
		103°29' on Deschambault Lake closed			Jan Lake, northeast of Busteed
		to all fishing March 1 to June 15			Island, at 54°58' 102°52'45'' closed to
Flotten Lake	6A	Walleye limit 3, only 1 over 55 cm			all fishing March 1 to May 31; Brock
Flotten River	6A	Walleye limit 3, only 1 over 55 cm			Bay and water surrounding Harper
Fourth Mustus Lake	6A	Walleye limit 3, only 1 over 55 cm			Island from point west of Harper
Frobisher Lake	8A	Including Simonds Channel, Walleye			Island at 54°52'51″ 103°0'46'' to the
		limit 3, only 1 over 55 cm			northern most tip of Harper Island at 54°53'1" 103°0'12" to the point
George Lake	8B	(56°14' 106°20') CR1 limits			southeast of Harper Island at
Gordon Lake	7B	(55°50' 106°28') CR2 limits			54°52'4" 102°59'29'' closed to
Greig Lake	6A	Walleye limit 3, only 1 over 55 cm			angling March 1 to June 15
Gross Lake	7C	(55°29' 104°36') CR3 limits	Jean Lake	8B	(56°11' 106°28') CR3 limits
Hackett Lake	6B	Walleye limit 3, only 1 over 55 cm	Jeannette Lake	6A	Walleye limit 3, only 1 over 55 cm
Hanson Lake	6D	See Bad Carrot Lake	Jet Lake	6B	Stocked trout; open all year

Indicates CR water Indicates stocked trout water - open all year Please note: all dates are inclusive.					
Water	Ma	Special Regulation	Water	Map	Special Regulation
Johannsen Lake	7D	(55°38' 103°47') CR3 limits	Matheson Lake	6A	Walleye limit 3, only 1 over 55 cm
Johnston Lake	6A	Walleye limit 3, only 1 over 55 cm	McCall Lake	7D	(55°09' 102°23') CR3 limits
Junction Lake	6C	Stocked trout; open all year	McCulloch Lake	7D	(55°34' 103°41') CR3 limits
Keeley Lake (including	6A	Walleye limit 2, only 1 over 55 cm;	McCusker River	7A	Closed to all fishing March 1 to June 30
Broad Creek to Hwy 903)		pike limit 3, only 1 over 75 cm	McEwen Lake	8C	(56°09' 104°51') CR1 limits
Keeley River	7A	Between Jans Bay of Canoe Lake and	McNichol Lake (includes	7C	Walleye limit 2, only 1 over 55 cm;
		55°N closed to all fishing all year	Barker, Devil, Otter)		pike limit 3, only 1 over 75 cm
Kimball Lake	6A	Walleye limit 3, only 1 over 55 cm	McRobbie Lake	6E	Stocked trout; open all year
Kit Lake	6C	Stocked trout; open all year	Mekawap Lake	7C	Stocked trout; open all year
Konuto Lake	6D	CR1 limits; closed to all fishing April	Meadow Lake	6A	Reduced walleye / lake trout limits;
		1 to June 30	Provincial Park		see tables for specific waters
Lac des lles	6A	Walleye limit 3, only 1 over 55 cm	Mercer River	7B	Mercer Lake to Besnard Lake including
Lac la Ronge	7C	CR1 limits; mandatory barbless			Mercer Bay of Besnard Lake closed to
		hooks; see Montreal / Potato rivers			angling all year
Lac lle a la Crosse	7B	Walleye limit 3, only 1 over 55 cm	Merritt Lake	6D	See Oskikebuk River
Land Lake	7C	(55°25' 104°42') CR3 limits	Mid Lake	6D	Stocked trout; open all year
Lepine Lake	6A	Walleye limit 3, only 1 over 55 cm	Mistohay Creek	6A	Walleye limit 3, only 1 over 55 cm
Lepp Lake	7D	(55°13' 103°58') CR1 limits	Mistohay Lake	6A	Walleye limit 3, only 1 over 55 cm
Lewis Lake	8C	(56°09' 104°55') CR3 limits	Mitchell Lake	7C	(55°04' 104°21') CR3 limits
Little Lake	6A	Walleye limit 3, only 1 over 55 cm	Moise Lake	7D	Stocked trout; open all year
Little Bear Lake	6C	Lake trout limit 2, only 1 over 65 cm;	Montreal Lake	6C	Walleye limit 1
		lake trout limit 0 from September 10	Montreal River	7C	Highway 2 bridge centerline to Lac la
		to November 10			Ronge and part of Lac la Ronge closed
Little Raspberry Lake	6A	Stocked trout limit 3, only 1 over 43			to angling all year
		cm; open all year	Mountain Lake	7C	See Twin Falls
Lussier Lake	7C	Stocked trout; open all year	Mullock Lake	7C	Stocked trout; open all year
Mackie Lake	5C	Stocked trout; open all year; boat	Musker Pond	5C	Stocked trout limit 2; open all year;
		motors over 5 hp prohibited			boat motors prohibited

Indicates CR water Indicates stocked trout water - open all year Please note: all dates are inclusive.

Central zone

Water	Ma	o Special regulation	Water	Map	Special regulation
Muskike Lake			Palf Creek	6D	
	7D	Closed to all fishing March 1 to May 31		60	Deschambault Lake extending 1 km south and 2 km west of narrows
Negan Lake	7D	Stocked trout; open all year	(continued)		
Nemeiben Creek	7C	(55°18.2' 105°12.2') CR1 limits			closed to all fishing March 1 to June 15
*Nemeiben Lake (including Head Lake)	7C	CR1 limits. Limit is inclusive of fish caught on both lakes.	Park Lake	7D	(55°07' 103°49') CR3 limits
Nesootao Lake (Twin)	6A	Walleye limit 3, only 1 over 55 cm	Paull Lake	8C	(56°08' 104°48') CR3 limits
Nipawin Lake	5C	Stocked trout limit 3, only 1 over 43	Pear Lake	5C	Stocked trout; open all year
Nipawili Lake	SC		Peitahigan Lake	6A	Walleye limit 3, only 1 over 55 cm
		cm; open all year; boat motors over 5 hp prohibited	Peltier Lake	7D	(55°34' 105°04') CR3 limits
	66		Peter Pond Lake	7A	Walleye limit 3, only 1 over 55 cm;
Nipekamew Lake	6C	Pike limit 4, only 1 over 75 cm	(Big and Little)		narrows from Fleury Point to Sandy
Nisbet Pond	5C	Stocked trout limit 2; open all year;			Point, including Vee Bay, Kisis
		boat motors prohibited			Channel from Peter Pond Lake to
Niska Lake & Channel	7A	Closed to all fishing March 1 to June 30			Churchill Lake and southern part of
Nistum Lake	6D	Stocked trout; open all year			Peter Pond Lake adjacent to Niska
Niven Lake	6A	Walleye limit 3, only 1 over 55 cm			Channel closed to all fishing March 1
Nunn Lake	7C	(55°16' 105°34') CR1 limits			to June 30
Opal Lake	6C	Stocked trout; open all year; electric	*Pierce Lake	6A	Walleye limit 3, only 1 over 55 cm; lake
		boat motors only	Theree Earce	07	trout limit 1, which must be between
Oskikebuk River	6D	From south bay of Oskikebuk Lake to			65 – 70 cm
		narrows in west arm of Deschambault	Pilling Lake	7D	(55°36' 103°44') CR3 limits
		Lake at 103°42', including Merritt Lake,	Pine Lake	6C	Stocked trout; open all year; boat
		closed to all fishing March 1 to June 15			motors over 5 hp prohibited
Otter Creek	6A	Walleye limit 3, only 1 over 55 cm	Pinehouse Lake	7B	All waters of an unnamed bay lying
Otter Lake (includes	7C	Walleye limit 2, only 1 over 55 cm;			south of a straight line from a point of
Barker, Devil,		pike limit 3, only 1 over 75 cm; Rattler			land at 55°21'28" 106°44'05" to the
McNichol)		Bay of Otter Lake and Stewart River			northwest point of an island at
		south of Ducker Lake closed to angling			55°21'10" 106°42'00" and from the
		April 1 to June 15			southern tip of that island to a point
Palf Creek	6D	Creek and Hidden Bay of(cont)			of land at 55°20'24'(next page)

Indicates CR water Indicates stocked trout water - open all year Please note: all dates are inclusive.

Indicates CR water Indicates stocked trout water - open all year Please note: all dates are inclusive.							
Water	Map	Special regulation	Water	Map	Special regulation		
Pinehouse Lake	7B	including the Massinahigan River	Rush Lake	6A	Walleye limit 3, only 1 over 55 cm		
(continued)		from Pinehouse Lake to 1 km west of	Rusty Creek	6A	Walleye limit 3, only 1 over 55 cm		
		the Highway 914 bridge and the	Rusty Lake	6A	Walleye limit 3, only 1 over 55 cm		
		Tippo River from the confluence of	Sapphire Lake	6C	Stocked trout; open all year;		
		the Massinahigan River to 55°18'50"			electric boat motors only		
		106°43'40" closed to angling April 1	Sand Lake	6C	Stocked trout; open all year		
		to May 31	Sandy Lake	7B	Stocked trout; open all year		
Piprell Lake	6C	Stocked trout; open all year	Sealey Lake	6C	Stocked trout; open all year		
Pointer Lake	7D	(55°38' 103°45') CR3 limits	Second Mustus Lake	6A	Walleye limit 3, only 1 over 55 cm		
Potato Lake	6C	Including Lower Potato Lake, closed to	Sedge Lake	6B	Stocked trout; open all year		
		angling April 1 to May 31	Sergent Lake	6A	Walleye limit 3, only 1 over 55 cm		
Potato River	7C	All waters of the Potato River closed	Shannon Lake	6C	Stocked trout; open all year		
		to angling April 1 to May 31, except	Shirley Lake	6B	Stocked trout; open all year		
		river section east of 105°15'50" and	Singh Lake	6C	Stocked trout; open all year		
		part of Lac La Ronge within 1 km of	Smoothstone Lake	6B	Walleye limit 1		
		river mouth closed to angling all year	Smoothstone River	7B	River section from 55°18'30"		
Pow Lake	7D	Closed to all fishing March 1 to May 31			106°37'30" to Pinehouse Lake and		
Primrose Lake	6A	Closed to angling all year			part of Pinehouse Lake within a 2 km		
Propp Lake	7C	(55°42' 104°09') CR3 limits			radius of the Smoothstone River		
Puskwakau River	6D	All waters of the Puskwakau River			mouth closed to angling April 1 to		
		closed to all fishing March 1 to June			June 20		
		15 (see Ballantyne Bay)	Snell Lake	6B	Stocked trout; open all year		
Ranger Lake	5C	Stocked trout; open all year	Stanley Lake	6A	Walleye limit 3, only 1 over 55 cm		
Redmond Lake	6A	Walleye limit 3, only 1 over 55 cm	Stapleford Lake	7C	(55°31' 105°08') CR3 limits		
Ridge Lake	6C	Stocked trout; open all year	Stewart Lake	7C	(55°34' 105°33') CR3 limits		
Road Lake	6C	Stocked trout; open all year	Stewart River	7C	See Otter Lake		
Round Lake	5B	Perch limit 25, only 10 may exceed	Stratton Lake	7C	(55°31' 105°05') CR3 limits		
(53°20' 106°02')		25 cm	Sturgeon Weir River	6D	South of Highway 106,(next page)		

Central zone

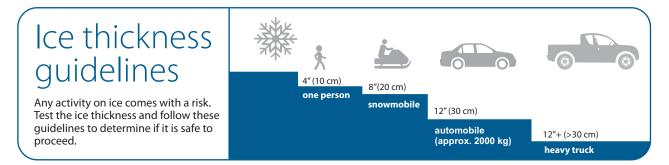
Indicates CR water Indicates stocked trout water - open all year Please note: all dates are inclusive.						
Water	Мар	Special regulation	Water	Мар	Special regulation	
Sturgeon Weir River	6D	including Attree Lake and part of	Unnamed Lake (Luttge)	7C	(55°32' 105°30') CR3 limits.	
(continued)		Amisk Lake near river mouth, closed	Unnamed Lake	7C	(55°32' 105°30') CR3 limits	
		to angling October 1 to May 31	(Leuzinger)			
Swanson Lake	8B	(56°10' 106°20') CR3 limits	Unnamed Lake (Nice)	6A	(54°33' 108°35') walleye limit 3,	
Tatukose Creek	6A	Walleye limit 3, only 1 over 55 cm			only 1 over 55 cm	
Ted's Lake	6B	Stocked trout; open all year	Unnamed Lake	7C	(55°28' 105°13') CR3 limits	
Terra Lake	6B	Stocked trout; open all year	(Two Williams)			
Third Mustus Lake	6A	Walleye limit 3, only 1 over 55 cm	Unnamed Lake	7C	(55°27' 105°32') CR3 limits	
Tobin Lake	5D	E.B. Campbell Dam to Francois	(Vertmont)			
		Finley Dam, including the Petaigan	Unnamed Lake	6C	(55°29' 105°25') CR3 limits	
		River: walleye/sauger limit 3	(Wildgoose)			
		(combined), only 1 over 86 cm,	Unnamed Lake	6C	(55°30' 105°28') CR3 limits	
		none may be between 55-86 cm;	(Wood Duck)			
		pike limit 4, only 1 over 115 cm,	Unnamed Lake	6C	(55°25' 105°28') CR3 limits	
		none may be between 75-115 cm;	(Woody)			
		mandatory barbless hooks; closed	Unnamed Lake	6A	(54°27' 108°35') walleye limit 3,	
		to angling April 1 to May 14			only 1 over 55 cm	
Torch Lake	5C	Walleye limit 3; only 1 over 50 cm;	Unnamed Lake	6A	(54°28' 108°39') walleye limit 3,	
		closed to angling April 1 to June 15			only 1 over 55 cm	
Turvey Lake	6A	Walleye limit 3, only 1 over 55 cm	Unnamed Lake	7D	(55°08' 102°23') CR3 limits	
Twin Falls	7C	From the westerly tip of the island	Unnamed Lake	7D	(55°10' 102°21') CR3 limits	
		upstream and the bay located	Unnamed Lake	7D	(55°13'54" 103°03'48") closed to	
		downstream of Twin Falls to the			angling April 1 to May 31	
		southwest tip of Eyinew Island,	Unnamed Lake	7D	(55°13'57" 103°04'03") closed to	
		including Early Bay, closed to angling			angling April 1 to May 31	
		April 1 to June 15	Unnamed Lake	7D	(55°19'30'' 102°35') CR3 limits	
Unnamed Lake (Eva)	7C	(55°31' 105°31') CR3 limits	Unnamed Lake	7C	(55°46' 105°26') CR3 limits	
Unnamed Lake (Heika)	7C	(55°32' 105°29') CR3 limits	Unnamed Lake	7C	(55°46' 105°34') CR3 limits	

Indicates CR water

Indicates stocked trout water - open all year Please note: all dates are inclusive.

Water	Map	Special regulation	Water	Мар	Special regulation
Unnamed Lake	7B	(56°11' 106°21') CR3 limits	Waterhen Lake	6A	Walleye limit 3, only 1 over 55 cm
Vivian Lake	6A	Stocked trout; open all year	Waterhen River	6A	Walleye limit 3, only 1 over 55 cm;
Wapawekka Lake	6C	Walleye limit 2, only 1 over 55 cm, all			lake trout limit 2, only 1 over 65 cm
		creeks and associated lakes flowing	Wells Lake	7C	(55°33' 105°37') CR3 limits
		into Horn Bay (54°55' 104°07') of	Weyakwin Lake	6C	Walleye limit 3, only 1 over 55 cm
		54°55'26" east to the western tip of an island at 54°55'27" 104°7'13" and from the eastern tip of that island south to the mainland at 54°55'17" 104°06'56" and the creek that flows into Radar Bay (54°56' 104°24') of Wapawekka Lake and the portion of Padar Bay east of	Whiteswan Lakes	6C	Lake trout limit 1; Whelan Bay closed to angling September 10 to November 10
			Wood Lake	7D	Including Grassy Narrows closed to all fishing March 1 to May 31
			Wye Lake	6A	Walleye limit 3, only 1 over 55 cm
			Wykes Lake	7D	(55°32' 103°33') CR3 limits
	1		Zander Lake	8A	(56°39' 108°05') CR3 limits

New regulations for a specific waterbody marked in red with an asterisk (*).

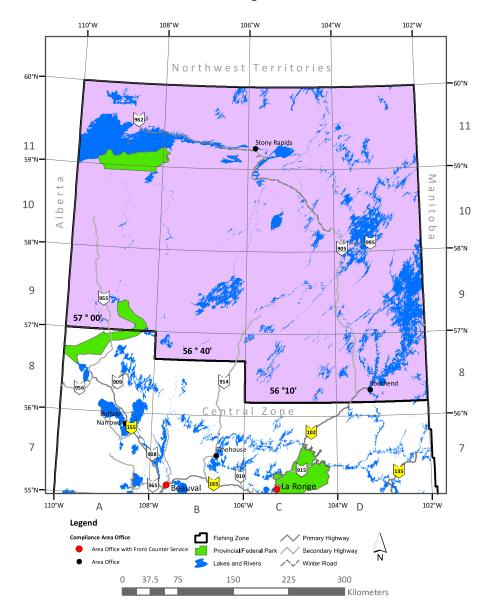


Please remember these are guidelines only. Ice conditions often change rapidly and can present serious safety risks. Visit <u>saskatchewan.ca/fishing</u> for more information on ice safety.

Northern zone - special regulations

2024-25 season dates: May 25, 2024 to April 15, 2025 See page 10 for catch-and-release (CR) water species limits. Contact your local ministry office or the Inquiry Centre at 1-800-567-4224 for clarification of all regulations.





Northern zone

Indicates CR water Indicates stocked trout water - open all year Please note: all dates are inclusive.

Water	Мар	Special regulation	Water	Мар	Special regulation	
Ahenakew Lake	10D	(58°02' 103°55') CR3 limits	Cree River	10C	CR1 limits from Giles Lake to	
Alces Lake	11A	(59°41' 108°21') CR3 limits	(58°57' 105°47')		Wapata Lake	
Amber Lake	9A	Stocked trout; open all year	Crooked Lake	10D	(58°43' 103°56') Cr3 limits	
Anderson Lake	8C	(56°32' 105°22') CR3 limits	Dodge Lake	11C	(59°50' 105°36') CR3 limits	
Babiche Lake	10D	(58°56' 103°34') CR3 limits	Dube Lake	10C	(58°35' 105°04') Cr3 limits	
Bannock Lake	10D	(58°51' 102°42') CR3 limits	Duncan Lake	9C	CR1 limits on Duncan Lake at the	
Bentley Lake	10D	(58°51' 103°22') CR3 limits	(57°34' 104°15')		junction of the Geikie and Wheeler	
Bird Lake	9C	(57°52' 104°21') CR3 limits			Rivers	
Boland Lake	9D	(57°52' 103°50') CR1 limits	Dunnet Lake	9D	(57°28' 103°32') CR3 limits	
Brakewell Lake	9D	(57°30' 103°43') CR3 limits	Durrant Lake	10C	(58°34' 104°25') CR3 limits	
Briggs Lake	9C	(57°53' 104°38') CR3 limits	Ed's Lake	9A	Stocked trout; open all year	
Cairns Lake	9D	(57°39' 103°19') CR3 limits Engler Lake		11B	(59°08' 106°52') CR2 limits	
Carlson Creek	9C	CR3 limits from 57°47'15'' 104°47'	Eynard Lake	11C	(59°58' 105°47') CR3 limits	
(57°47' 104°47')		to 57°52' 104°48'	Fond du Lac River	10D	CR1 limits from Wollaston Lake to	
Causier Lake	9D	(57°31' 103°49') CR3 limits	(59°17' 106°00')		the south end of Redwillow Rapids	
Charcoal Lake	10D	(58°49' 102°22') CR3 limits			at 58°31' 103°34'; CR3 limits from	
Charles Lake	9D	(57°23' 103°36') CR3 limits			Kosdaw Lake to Crooked Lake	
Cochrane River	10D	CR1 limits from Wollaston Lake to	Fontaine Lake	11B	(59°42' 106°27') CR2 limits	
(58°45' 103°00')		Bigstone Rapids at 58°49' 102°45'	Fontaine Lake	9A	Stocked trout; open all year	
Collins Creek	10D	CR1 limits from Kewen Lake to	Forsyth Lake	10C	(58°37' 104°42') CR3 limits.	
(58°10' 103°45')		Wollaston Lake	Geikie River	9C	CR1 limits from Wollaston Lake to	
Compulsion River	9D	CR1 limits from Wollaston Lake to	(57°18' 104°40')		the north end of Duncan Lake at	
(57°40' 103°24')		point on river at 57°33' 103°37'			57°33' 104°12'	
Conacher Lake	9D	(57°20' 103°01') CR2 limits	Ghana Lake	8D	(56°40' 103°28') CR3 limits	
Corson Lake	10D	(58°44' 103°45') CR3 limits	Gillespie Lake	9D	(57°06' 103°28') CR3 limits	
Costigan Lake	8B	(56°11' 106°21') CR2 limits	Gow Lake		(56°28' 104°29') CR1 limits	
Crampean Lake	10D	(58°15' 102°54') CR3 limits	Grandin Lake	11C	(59°46' 105°58') CR3 limits	

Northern zone

Indicates CR water Indicates stocked trout water - open all year Please note: all dates are inclusive.

Water	Мар	Special regulation	Water	Мар	Special regulation	
Granger Lake	10C	(58°33' 105°12') CR2 limits	Kirkpatrick Lake	9C	(57°54' 104°39') CR3 limits	
Grayson Lake	8C	(56°17' 104°37') CR1 limits	Kirsch Lake	9C	(57°56' 105°16') CR1 limits	
Hannah Lake	11D	(59°06' 102°34') CR3 limits	Klemmer Lake	10D	(58°21' 102°45') CR3 limits	
Haresign Lake	8C	(56°52' 105°56') CR2 limits	Kosdaw Lake	10C	(58°55' 104°01') CR3 limits	
Hasbala Lake	11D	(59°57' 102°00') CR3 limits	Kroeker Lake	10D	(58°17' 102°56') CR3 limits	
Hastings Lake	8C	(56°54' 105°27') CR3 limits	Lampin Lake	10D	(58°09' 103°54') CR3 limits	
Hatchet Lake	10D	(58°38' 103°40') CR3 limits	Le Drew Lake	10D	(58°34' 103°55') CR3 limits	
Hawkrock River	11C	CR1 limits from Forsyth Lake to	Little Yalowega Lake	9C	(57°48' 104°53') CR2 limits	
(58°55' 104°47')		Umfreville Lake	Lloyd Lake	9A	(57°22' 108°57') CR2 limits	
Hedman Lake	9D	(57°09' 103°05') CR3 limits	Lower Foster Lake	8C	(56°33' 105°23') CR2 limits	
Hobson Lake	8B	(56°49' 106°11') CR2 limits	Lucie Lake	9D	(57°40' 103°52') CR3 limits	
Hodges Lake	9C	(57°20' 104°50') CR1 limits	MacFarlane River	11B	CR2 limits from river mouth on	
Holmesa-Court Lake	8C	(56°15' 105°02') CR3 limits	(59°12' 107°58')		Athabasca Lake at 59°12' 107°58' to	
Hooker Lake	10D	(58°13' 102°45') CR3 limits			midpoint of first rapids 10 km	
Horvath Lake	8D	(56°51' 103°27') CR3 limits			upstream at 59°08' 107°53'	
Hull Lake	10D	(58°09' 102°28') CR3 limits	MacKenzie Lake	9D	(57°50' 102°43') CR2 limits	
Hydichuk Lake	10D	(58°03' 102°46') CR3 limits	Manson Lake	10D	(58°39' 103°16') CR3 limits	
Jackson Lakes	9D	(57°46' 103°34') CR1 limits	Many Islands Lake	11D	(59°42' 102°10') CR1 limits	
Johnson Lake	9C	(57°26' 104°11') CR3 limits	Mathison Lake	10C	(58°29' 104°54') CR2 limits	
Johnston Lake	10C	(58°16' 104°46') CR2 limits	Mawdsley Lake	8B	(56°47' 106°07') CR2 limits	
Kalheim Lake	10D	(58°52' 102°01') CR3 limits	McConnell Lake	9D	(57°50' 103°35') CR3 limits	
Kane Lake	8D	(56°54' 103°32') CR3 limits	McDonald Creek	10C	CR1 limits from McDonald Creek to	
Kernaghan Lake	10C	(58°40' 104°10') CR3 limits	(58°48' 105°08')		Pattyson Lake	
Kerslake Lake	10D	(58°16' 102°41') CR3 limits	McDonald Lake	8C	(56°15' 104°41') CR1 limits	
Kewen Lake	10D	(58°11' 103°51') CR3 limits	McDonald River	9D	(57°39' 104°39') CR3 limits	
Kidd Lake	10D	(58°00' 103°52') CR3 limits	McIntyre River	11C	CR1 limits from rapids to Pinkham	
Kimiwan Lake	11C	(59°56' 105°54') CR3 limits	(59°18' 104°09')		Lake (59°18' 104°04') (next page)	

Indicates CR water Indicates stocked trout water - open all year Please note: all dates are inclusive.						
Water	Мар	Special regulation	Water	Мар	Special regulation	
McIntyre River	11C	and to rapids 17 km upstream	Otherside River	11B	point of river 1 km upstream of	
(59°18' 104°09')		(59°22' 104°02'), including a	(continued)		Richards Lake (59°12' 107°14')	
(continued)		southwest bay at 59°18' 104°12'	Patterson Lake	11D	(59°56' 102°18') CR1 limits	
Michael Lake	9D	(57°51' 104°00') CR3 limits	Paull Lake	8C	(56°08' 104°48') CR3 limits	
Middle Foster Lake	8C	(56°38' 105°25') CR3 limits	Pawliuk Lake	9C	(57°50' 104°41') CR3 limits	
Misaw Lake	11D	(59°52' 102°30') CR1 limits	Pearce Lake	9D	(57°45' 102°44') CR2 limits	
Moffatt Lake	10D	(58°17' 103°47') CR3 limits	Pipestone Lake	9B	(57°54' 106°35') CR1 limits	
Moore Lakes	9C	(57°27' 105°03') CR3 limits	Poulton Lake	9C	(57°50' 104°27') CR3 limits	
Morell Lake	9D	(57°37' 103°46') CR3 limits	Premier Lake	11B	(59°53' 106°05') CR3 limits	
Morwick Lake	9D	(57°30' 103°19') CR3 limits	Pritchard Lake	8D	(56°45' 103°33') CR3 limits	
Mullin Lake	9D	(57°37' 103°17') CR3 limits	Reilly Lake	9D	(57°12' 103°10') CR2 limits	
Mullins Lake	10C	(58°09' 104°51') CR3 limits	Reindeer Lake	9D	(57°30' 102°15') CR1 limits	
Murphy Lake	10C	(58°26' 104°21') CR3 limits	Reindeer River	8D	River south of 56°10' 103°11' closed	
Myers Lake	9C	(57°24' 105°27') CR3 limits			to angling March 31 to May 14	
Nokomis Lake	9D	(57°00' 103°00') CR3 limits	Reisner Lake	9D	(57°47' 103°35') CR3 limits	
Nordbye Lake	11D	(59°04' 103°30') Cr3 limit s	Reynolds Lake	9D	(57°56' 102°45') CR3 limits	
Obst River	10C	CR3 limits from Waterfound Bay to	Richards Lake	11B	(59°10' 107°10') CR2 limits	
(58°51' 103°35')		river narrows 15 km upstream at	Riou River	11B	CR2 limits from Richards Lake to point	
		58°49' 103°52'	(59°08' 106°44')		on river 1 km upstream of Engler Lake	
Oliver Lake	8D	(56°56' 103°22') CR3 limits	Rupert Lake	8C	(56°54' 105°03') CR3 limits	
Oman Lake	11C	(59°42' 106°45') CR3 limits	Rutherford Lake	9D	(57°21' 103°17') CR3 limits	
Oriordan Lake	9D	(57°40' 103°47') CR3 limits	Salaba Lake	9D	(57°45' 103°41') CR3 limits	
Otherside River	11B	CR2 limits from river mouth at	Scott Lake	11B	(59°55' 106°18') CR3 limits	
(59°16' 106°55')		Otherside Bay on Athabasca Lake	Scrimes Lake	10D (58°34' 103°26') CR3 limits		
		defined by a small point of land on	Scutt Lake 9D (57°38' 103°37')		(57°38' 103°37') CR1 limits	
		the northwest shore of Otherside	Selwyn Lake	11C	(60°00' 104°30') CR3 limits	
		Bay (59°16' 106°55') to the <i>(cont.)</i>	Shagory Lake	11C	(59°53' 104°58') CR3 limits	

New regulations for a specific waterbody marked in red with an asterisk (*).

Northern zone

Indicates CR water Indicates stocked trout water - open all year Please note: all dates are inclusive.

Water	Мар	Special regulation	Water	Мар	Special regulation	
Simpson Lake	9D	(57°41' 103°37') CR3 limits	Unnamed Lake	9D	(57°42' 103°08') CR3 limits	
Sovereign Lake	11C	(59°57' 105°39') CR3 limits	Unnamed Lake	9C	(57°43' 104°56') CR3 limits	
Spence Lake	9D	(57°33' 103°34') CR3 limits	Unnamed Lake	10D	(58°33' 104°03') CR3 limits	
Swan Lake	9D	(57°33' 103°03') CR3 limits	Virgin River	9A	CR1 limits on all rapids outflowing	
Tadei Lake	8B	(56°48' 106°01') CR2 limits	(57°02' 108°17')		from Careen Lake (57°00' 108°17'),	
Thrift Lake	10D	(58°44' 103°24') CR3 limits			including 100 m upstream and	
Torwalt Lake	10D	(58°18' 103°53') CR3 limits			downstream of rapids	
Townsend Lake	9C	(57°38' 104°44') CR3 limits	Vollhoffer Lake	9C	(57°35' 104°54') CR3 limits	
Tremblay Lake	8C	(56°28' 104°42') CR1 limits	Wapata Lake	10C	(58°51' 105°43') CR1 limits	
Umpherville Lake	9C	(57°53' 104°19') CR3 limits	Ward Creek	10C	CR2 limits between mouth of	
Umpherville River	10D	CR1 limits from Wollaston Lake to	(58°37' 104°40')		Forsyth Lake at 58°37' 104°40' and	
(58°05' 103°48')		the north end of Ahenakew Lake at			unnamed lake 50 km upstream at	
		58°05' 103°50'			58°23' 104°51'	
Unnamed Lake	10D	(58°19'30'' 103°48'30'') CR3 limits	Ward Lake	10C	(58°35' 104°35') CR3 limits	
Unnamed Lake	8C	(56°16' 104°45') CR2 limits	Waterbury Lake	10C	(58°10' 104°22') CR2 limits	
Unnamed Lake	10D	(58°20' 103°51'30'') CR3 limits	Waterfound Bay	10C	(58°48' 104°03') CR3 limits	
Unnamed Lake	9C	(57°36' 104°18') CR3 limits	Waterfound River	10C	CR1 limits from Durrant Lake to	
Unnamed Lake	10D	(58°01' 103°46') CR3 limits	(58°28' 104°35')		Theriau Lake; CR3 limits from	
Unnamed Lake	9D	(57°02'57'' 103°17'00'') CR3 limits			Waterfound Bay to Durrant Lake	
Unnamed Lake	9D	(57°03'21" 103°17'37") CR3 limits	Wayo Lake	11B	(59°56' 106°21') CR3 limits	
Unnamed Lake	9C	(57°25'26'' 104°56'39'') CR3 limits	West Lake	8D	(56°51' 103°20') CR3 limits	
Unnamed Lake	9C	(57°26'50'' 104°57'14'') CR3 limits	Whigham Lake	10C	(58°48' 104°25') CR3 limits	
Unnamed Lake	9C	(57°27'20" 104°57'11") CR3 limits	Wollaston Lake	10D	(58°15' 103°15') CR1 limits	
Unnamed Lake	9C	(57°27'25" 104°58'06") CR3 limits	Yalowega Lake	9C	(57°48' 104°53') CR2 limits	
Unnamed Lake	9C	(57°27'27" 104°57'23") CR3 limits	Zengle Lake	9D	(57°55' 102°33') CR2 limits	
Unnamed Lake	9C	(57°27'36" 104°56'24") CR3 limits	Zimmer Lake	9C	(57°09' 105°33') CR2 limits	

Catch-and-release fishing



Catch-and-release fishing continues to increase in popularity in Saskatchewan. It is important to follow best practices to limit injuries or death. Factors such as handling, hook placement and environmental conditions can influence post-release mortality.

Proper tools for effective catch-and-release

- Needle nose pliers, hemostats or special hook-removing devices.
- Line cutters for deeply hooked fish.
- Landing net or cradle. Landing nets or cradles should be constructed with nonabrasive, knotless materials such as rubber or tangle-free coated nylon. Cradles are recommended for larger fish such as pike.
- Wet cloth glove and camera (if you want to take a picture).

Angling techniques for effective catch-and-release

- Land the fish as quickly as possible to avoid fish exhaustion. The tackle used should match the size of the fish targeted; avoid intentionally using light tackle to prolong the catch.
- Catch-and-release fishing in depths greater than nine metres (30 feet) should be avoided. Most Saskatchewan fish species are unable to rapidly adjust to the changes in water pressure as they are pulled towards the surface, resulting in greater mortality of released fish.
- Venting of distended swim bladders, or fizzing, is discouraged, as it can cause stress and has the potential to harm other internal organs.
- Use unscented artificial lures rather than bait or other organic materials (e.g. dough balls, corn) to minimize deep hooking of fish.
- Limit your angling during periods of extreme heat or cold, as extreme temperatures can contribute to post-release mortality.

Fish and Wildlife Development Fund

Donations can be made to the Fish and Wildlife Development Fund (FWDF) to help maintain Saskatchewan's fish and wildlife populations. Contributions can be directed to the FWDF's fish enhancement and/or wildlife development programs. Monies directed to fish enhancement will be used for priority fisheries programs, such as upgrading the aging infrastructure at the Saskatchewan Fish Hatchery and the development of a walleye culture facility. A tax receipt will be issued for contributions of \$20 or more. Login to your HAL account to make a donation.

29

Fish handling techniques for effective catch-and-release

- Minimizing air exposure is one of the most important factors in limiting post-release mortality. Ideally, fish should be released without removing them from the water.
- Single, barbless and/or circle hooks can help reduce handling time and air exposure.
- Handle the fish as quickly and as little as possible (ideally, less than 30 seconds). Use a wet cloth glove or wet hand to prevent damage to the fish's protective mucus coating.
- Once a fish is landed, be careful not to let it flop around, as this can lead to injuries.
- Do not hold or support a fish's weight by the gills, gill cover or eyes. If a fish must be held, hold it in a horizontal position, with one hand placed under the forward belly area and the other hand gently around the tail area. This will help minimize damage to the fish's spine and internal organs.
- If a fish is hooked in a vital area such as the gullet, gill or eye, consider keeping the fish if regulations allow, as post-release survival of these fish is greatly reduced.
- If you must release a deeply hooked fish, consider cutting the line close to the hook and follow proper release techniques.
- Hold a fish horizontal in the water until it is fully revived and swims away on its own. Move the fish in an S-shaped pattern to run water through its gills.
- If you must release fish that have been retained in a livewell, proper management of your livewell is crucial. Stress from prolonged confinement and low dissolved oxygen levels from overcrowding and/or warm water can result in higher mortality rates. Limit the number of fish in a livewell to 0.1 kg of fish per litre of water, or roughly one pound of fish per gallon of water. Limiting retention time in a livewell can also help reduce stress and improve post-release mortality.
- If a fish is bleeding or cannot be revived, count that fish towards your limit if regulations allow.

Packaging your fish for transport



(1) Whole (Round)
- head and entrails intact
- can be easily counted and identified



(2) Headless Dressed

- head and entrails removed
- can be easily counted and identified



(3) Fillets

- at least 2.5 cm (1 in) patch of skin and scales intact on body (not belly)
- only two fillets per package
- can be easily counted and identified

Weigh your fish with a ruler

Fish can be harmed when weighed. To protect your fish, take a length measurement. With this chart, you can quickly determine the approximate weight of your fish if you know its length.

TOTAL	LENGTH		APPRO	XIMATE WE	IGHT, KG				
cm	in.	Perch	Grayling	Walleye	Lake trout	Pike			
20	7.80	0.11	0.08	0.06	0.06	0.07			
28	10.9	0.31	0.22	0.18	0.17	0.18			
36	14.0	0.67	0.46	0.41	0.37	0.36			
44	17.2	1.25	0.85	0.79	0.72	0.64			
52	20.3		1.41	1.36	1.24	1.04			
60	23.4		2.18	2.16	1.98	1.56			
68	26.5			3.24	2.98	2.23			
76	30.0			4.65	4.29	3.06			
84	32.8			6.44	5.94	4.07			
92	35.9				8.00	5.28			
100	39.0				10.50	6.70			
120	46.8				19.03	11.28			
140	54.6					17.51			

How to measure a fish

Lay the fish on its side, with the mouth closed and the tail lobes pressed together. Measure the length in a straight line along a flat surface from the tip of the nose to the end of the tail.



To Convert:

Centimetres to Inches = Inches to Centimetres = Kilograms to Pounds =

- multiply by 0.39
- multiply by 2.54
- multiply by 2.21

Pounds to Kilograms = multiply by 0.45

Fishing access

Most Saskatchewan angling waters are open to the public; however, access may be restricted in some cases, including:

- A fishing licence does not entitle you to fish on private property without the owner's permission. Doing so would constitute trespassing.
- The owner's permission is required to fish any privately stocked waters or where fish are being raised under a fish farming licence.
- Permission from the First Nation Chief or Band Council is required to fish on First Nations reserve lands.

Fish of Saskatchewan



Arctic grayling - Purple iridescence on sides, large dorsal fin. Average size: 0.5 kg (1.1 lb).



Brook trout - Sides have white and red spots surrounded by blue haloes. Average size: 0.5 to 1 kg (1.1 to 2.2 lbs).



Bullhead (brown & black) - Tail square, not forked, four pairs of barbels present. Average size: Less than 1 kg (2.2 lbs).



Carp - Large heavy scales on body, two pairs of barbels at edge of mouth. Average size: 1 to 5 kg (2.2 to 11 lbs).



Goldeye - Silver to dark blue in colour with large, bright yellow eyes. Leading edge of dorsal fin above anal fin. Average size: Less than 0.5 kg (1.1 lbs).



Lake whitefish - Small head, nose overhangs lower jaw, silvery in colour. Average size: 0.5 to 1.5 kg (1.1 to 3.3 lbs).



Bigmouth buffalo - Large mouth at tip of snout with no barbels present. Large scales on body with soft-rayed fins. Average size: 3 to 6 kg (6.6 to 13.23 lbs).



Brown trout - Tail square, not forked, light brown with black and rusty spots. Average size: 1 to 2.5 kg (2.2 to 5.5 lbs).



Burbot - Head flattened, single barbel below mouth. Average size: 1 to 1.5 kg (2.2 to 3.3 lbs).



Channel catfish - Tail deeply forked, four pairs of barbels present. Average size: 1 to 2 kg (2.2 to 4.4 lbs).



Lake trout - Deeply forked tail fin, colour is dark grey-green with light spots. Average size: 1 to 2.5 kg (2.2 to 5.5 lbs).



Largemouth bass - Large head and mouth, spiny dorsal fin. Average size: 0.5 to 1.5 kg (1.1 to 3.3 lbs).

32



Mooneye - Similar in appearance to goldeye, but with leading edge of dorsal fin ahead of anal fin.

Average size: less than 0.5 kg (1.1 lbs).



Northern pike - Body long and torpedo shaped, large mouth with many sharp teeth. Average size: 1 to 2.5 kg (2.2 to 5.5 lbs).



Rainbow trout - Mature fish have a pink/red band on each side. Average size: 0.5 to 2 kg (1.1 to 4.4 lbs).



Rock bass - Body is deep and narrow, eyes are red/orange in colour. Average size: less than 0.5 kg (1.1 lbs).



Sauger - No white lobe on lower tail fin, dorsal fin with black spots. Average size: less than 0.5 kg (1.1 lbs).



Splake (Lake trout hybrid) - Body greenish in colour, with yellowish spots and heavy body.

Average size: 1 to 2 kg (2.2 to 4.4 lbs).



Smallmouth bass - Colour may vary from green to olive with dark vertical bars along the side. Spiny dorsal fin. Average size: 1.35 kg (2.98 lbs).



Lake sturgeon - Shark-like tail fin. Pointed snout with four barbels. Average size: 3 to 10 kg (6.6 to 22 lbs).



Tiger trout (Brook trout/Brown trout hybrid) - Yellow/brown in colour, wormshaped mark on sides. Average size: 0.5 to 1 kg (1.1 to 2.2 lbs).



Yellow perch - Golden colour with black bars, spiny dorsal fin. Average size: 0.2 to 0.5 kg (0.44 to 1.1 lbs).



Walleye - White mark on lower lobe of tail fin, spiny dorsal fin. Average size: 0.5 to 1.5 kg (1.1 to 3.3 lbs).





Help keep aquatic invasive species out of our waters.

Clean, drain and dry all aquatic equipment.



Before returning home from out of province, visiting Saskatchewan or moving between waters within the province, make sure to:

CLEAN

all visible plants, animals and mud

DRAIN

all onboard water and leave plugs out during transport - it's the law

DRY

your watercraft and all related gear for at least five days in the hot sun if rinsing is not available. Dispose of unwanted leeches and worms in the trash and dump bait bucket water on land.



To report suspect invasive species, call the TIPP Line toll-free at 1-800-667-7561.

Saskatchewan

saskatchewan.ca/invasive-species